June 6, 2018 File: File Number

Attention: Roland Milligan, Development Officer

MD of Pincher Creek Box 279 Pincher Creek Alta TOK 1W0 Canada

Dear Roland,

Reference: Riverview Wind Farm Development Permit

I, Stacey Stauffer consent to Stantec Consulting Ltd and Enel Alberta Wind Inc. submitting a development permit application for the proposed Riverview Wind Farm on lands in the project area that are under my control.

Best regards,

Stacey Stauffer

tau Stagey Stauffer

.....

c. C.C.

dj document4

Design with community in minic

June 6, 2018 File: File Number

Attention: Roland Milligan, Development Officer

MD of Pincher Creek Box 279 Pincher Creek Alta TOK 1WO Canada

\$

Dear Roland,

Reference: Riverview Wind Farm Development Permit

I, Stacey Stauffer consent to Stantec Consulting Ltd and Enel Alberta Wind Inc. submitting a development permit application for the proposed Riverview Wind Farm on lands in the project area that are under my control.

Best regards,

Stauffer Ranches Inc. Stacey Stauffer

c. C.C.

dj document4



DEVELOPMENT PERMIT APPLICATION FOR WIND ENERGY CONVERSION SYSTEMS

DEVELOPMENT PERMIT APPLICATION NO. 2018 - 49

Date Application Received ______

PERMIT FEE ______ RECEIPT NO. _____

Turbines

SECTION 1: GENERAL INFORMATION (completed by all permit applicants)

Applicant: ______ Pincher Creek , L.P. c/o Enel Alberta Wind Inc. (a subsidiary of Enel Green Power North America, Inc.)

Address: 1110–1255 Boulevard Robert Bourassa Montréal, Québec, H3B 3W7 Telephone: (514) 397-0463

Owner of Land (if different from above): Stacey and Michel Stauffer

Address:

Interest of Applicant (if not the owner): Developer

SECTION 2: PROPOSED DEVELOPMENT (completed by all permit applicants)

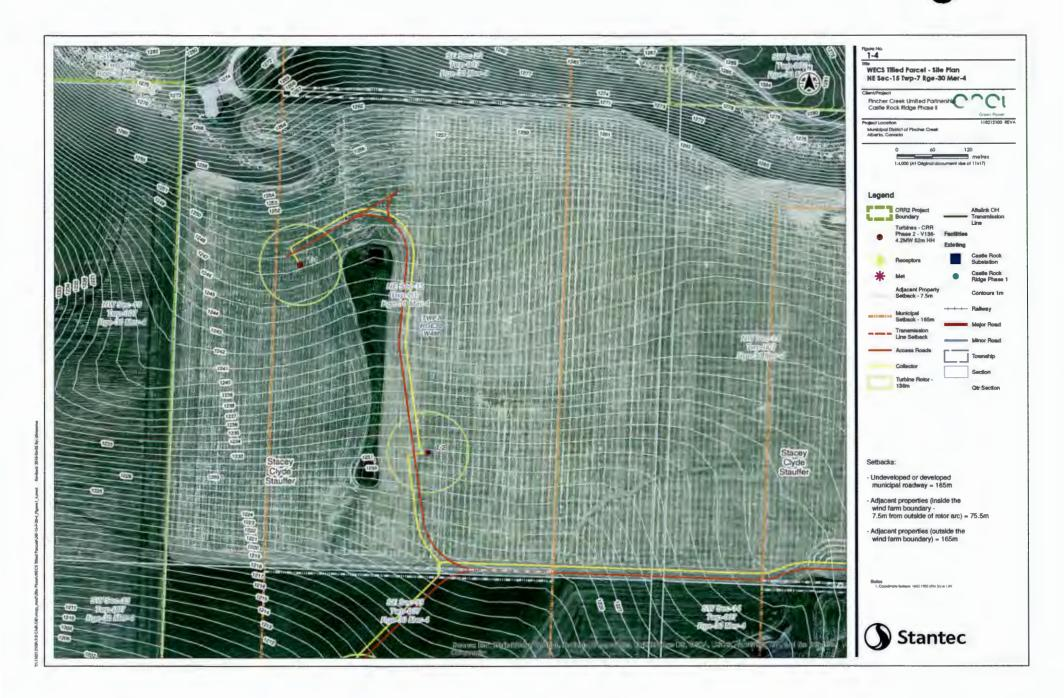
I/We hereby make application for a Development Permit in accordance with the plans and supporting information submitted.

A BRIEF DESCRIPTION OF THE PROPOSED DEVELOPMENT IS AS FOLLOWS:

Total number of new WECS:		2		
Category of Proposed WECS:		3		
If expansion of existing, the overall to	otal:	2		
Legal Description of Lands to be Use	ed: I	Lot(s)	Block(s)	Plan
	(Quarter Section	Sec-15 Twp-7	Rge-30 Mer-4
Estimated Value of Construction:	N//	Ą		
Estimated Commencement Date:	September 2018			
Estimated Completion Date:	De	cember 2019	9	
mention e e pretion bater				

All of the following must be attached before the application is considered complete. The Development Officer shall determine completeness and refuse all applications that are incomplete.

LAND USE DISTRICT: Wind Farm Industrial Attached Accurate Site Plan: Attached **Elevations or Scale:** Attached Photos or Representations of Proposed WECS: Attached Manufacturers Specifications: M Attached Analysis of Visual Impact: Attached Analysis of Noise: Attached Report on any Public Consultation: Attached **Reclamation/Decommissioning Plan:** M Attached Impact on Local Road System: Attached Setback and Separation Distance Chart: Attached **Tower Access and Safety:** Attached Color and Finish: **Results of Applicant Circulation to Other Government Levels:** Attached Alberta Utilities Board Attached **Tranport Canada** Attached NAV Canada Attached Alberta Tourism, Parks, Recreation and Culture Attached Alberta Environment Attached Alberta Infrastructure and Transportation N/A Attached Alberta Sustainable Resources



.

SpinIIHost

Preview

S LINC SHORT LEGAL TITLE NUMBER 0021 477 005 4;30;7;15;NE 131 096 513 +1 LEGAL DESCRIPTION MERIDIAN 4 RANGE 30 TOWNSHIP 7 SECTION 15 QUARTER NORTH EAST EXCEPTING THEREOUT ALL MINES AND MINERALS AND THE RIGHT TO WORK THE SAME AREA: 64.7 HECTARES (160 ACRES) MORE OR LESS ESTATE: FEE SIMPLE MUNICIPALITY: MUNICIPAL DISTRICT OF PINCHER CREEK NO. 9 REFERENCE NUMBER: 941 041 807 +1 REGISTERED OWNER(S) REGISTRATION DATE (DMY) DOCUMENT TYPE VALUE CONSIDERATION 131 096 513 29/04/2013 TRANSFER OF LAND SEE INSTRUMENT OWNERS STACEY CLYDE STAUFFER AND MICHEL MARIE STAUFFER BOTH OF: ALBERTA TOK 1WO AS JOINT TENANTS (DATA UPDATED BY: 131107583)

Close



Municipal District of Pincher Creek P.O. Box 279 Pincher Creek, AB TOK 1W0 Phone: 403.627.3130 • Fax: 403.627.5070

DEVELOPMENT PERMIT APPLICATION FOR WIND ENERGY CONVERSION SYSTEMS

DEVELOPMENT PERMIT APPLICATION NO. 2018-50

Date Application Received _____

PERMIT FEE _____

RECEIPT NO.

SECTION 1: GENERAL INFORMATION (completed by all permit applicants)

Applicant: _____ Pincher Creek , L.P. c/o Enel Alberta Wind Inc. (a subsidiary of Enel Green Power North America, Inc.)

Address: 1110–1255 Boulevard Robert Bourassa Montréal, Québec, H3B 3W7 Telephone: (514) 397-0463

Owner of Land (if different from above): Stacey and Michel Stauffer

Address:_

Interest of Applicant (if not the owner): Developer

SECTION 2: PROPOSED DEVELOPMENT (completed by all permit applicants)

I/We hereby make application for a Development Permit in accordance with the plans and supporting information submitted.

A BRIEF DESCRIPTION OF THE PROPOSED DEVELOPMENT IS AS FOLLOWS:

Total number of new WECS:	2			
Category of Proposed WECS:	3			
If expansion of existing, the overall to	otal: 2			
Legal Description of Lands to be Use	d: Lot(s)	Block(s)	Plan	
	Quarter Secti	on SE Sec-15 Tw	p-7 Rge-30 Mer-4	
Estimated Value of Construction:	N/A			
Estimated Commencement Date:	September 2018			
Estimated Completion Date:	December 2019			

Turbines 3,4

All of the following must be attached before the application is considered complete. The Development Officer shall determine completeness and refuse all applications that are incomplete.

Wind Farm Industrial LAND USE DISTRICT: Attached Accurate Site Plan: Attached **Elevations or Scale:** Attached Photos or Representations of Proposed WECS: Attached Manufacturers Specifications: Attached Analysis of Visual Impact: Attached Analysis of Noise: Attached **Report on any Public Consultation:** Attached **Reclamation/Decommissioning Plan:** M Attached Impact on Local Road System: Attached Setback and Separation Distance Chart: Attached **Tower Access and Safety:** Attached **Color and Finish: Results of Applicant Circulation to Other Government Levels:** Attached Alberta Utilities Board N Attached **Tranport Canada** Attached **NAV** Canada M Attached Alberta Tourism, Parks, Recreation and Culture Attached Alberta Environment Attached **Alberta Infrastructure and Transportation** N/A Attached Alberta Sustainable Resources

SECTION 4: AUTHORIZATION

The information given on this form is full and complete and is, to the best of my knowledge, a true statement of the facts in relation to this application for a Development Permit.

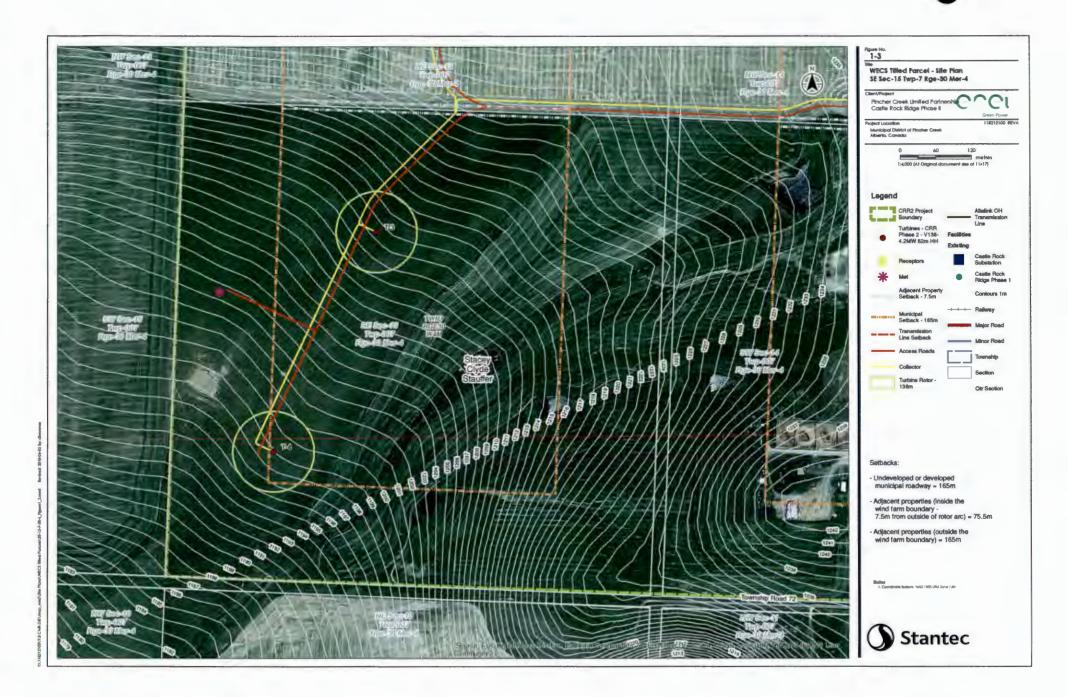
I also consent to an authorized person designated by the municipality to enter upon the subject land and buildings for the purpose of an inspection during the processing of this application.

_{DATE:} June 5, 2018

Applicant Horain

Registered Owner

Information on this application form will become part of a file which will be considered at a public meeting. Any portion of the application determined to be incomplete by the Development Officer shall be rectified before the application is accepted and a public meeting date is set.



Spiel and the second states

Preview

S LINC SHORT LEGAL 0021 476 981 4;30;7;15;SE TITLE NUMBER 011 155 711 +1 LEGAL DESCRIPTION MERIDIAN 4 RANGE 30 TOWNSHIP 7 SECTION 15 OUARTER SOUTH EAST EXCEPTING THEREOUT ALL MINES AND MINERALS AREA: 64.7 HECTARES (160 ACRES) MORE OR LESS ESTATE: FEE SIMPLE MUNICIPALITY: MUNICIPAL DISTRICT OF PINCHER CREEK NO. 9 REFERENCE NUMBER: 011 062 860 +1 _____ REGISTERED OWNER(S) REGISTRATION DATE (DMY) DOCUMENT TYPE VALUE CONSIDERATION ____ 011 155 711 06/06/2001 TRANSFER OF LAND SEE INSTRUMENT OWNERS STACEY CLYDE STAUFFER AND MICHEL MARIE STAUFFER BOTH OF: ALBERTA TOK 1W0 AS JOINT TENANTS

<u>Close</u>



DEVELOPMENT PERMIT APPLICATION FOR WIND ENERGY CONVERSION SYSTEMS

DEVELOPMENT PERMIT APPLICATION NO. 2018-51

Date Application Accepted

Date Application Received _____

PERMIT FEE _____ RECEIPT NO.

SECTION 1: GENERAL INFORMATION (completed by all permit applicants)

Applicant: _______Pincher Creek , L.P. c/o Enel Alberta Wind Inc. (a subsidiary of Enel Green Power North America, Inc.)

Address: _____ Telephone: _____ Telephone: _____

Owner of Land (if different from above): Stauffer Ranches

Address:_____

Interest of Applicant (if not the owner): Developer

SECTION 2: PROPOSED DEVELOPMENT (completed by all permit applicants)

I/We hereby make application for a Development Permit in accordance with the plans and supporting information submitted.

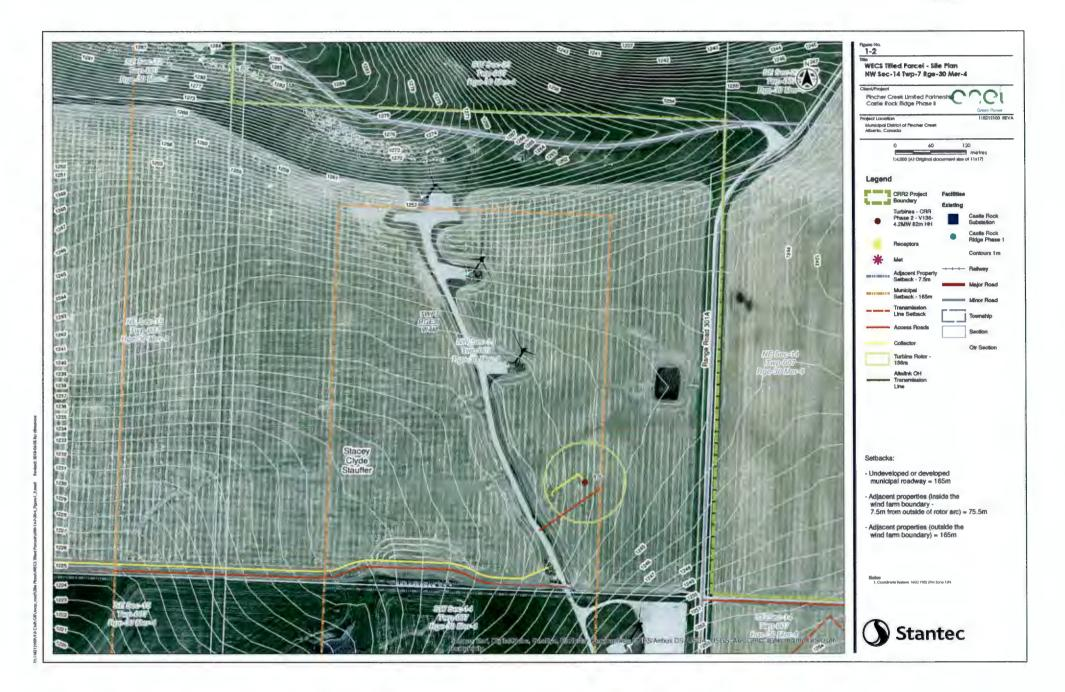
A BRIEF DESCRIPTION OF THE PROPOSED DEVELOPMENT IS AS FOLLOWS:

Total number of new WECS:	1			
Category of Proposed WECS:	3			
If expansion of existing, the overall	total: 4			
Legal Description of Lands to be Us	ed: Lot(s)	Block(s)	Plan	
	Quarter Sec	tion_NW Sec-14 Tw	p-7 Rge-30 Mer-	4
Estimated Value of Construction:	N/A			
Estimated Commencement Date:	September 2018			
Estimated Completion Date:	December 2019			
-				

Turbine 5

All of the following must be attached before the application is considered complete. The Development Officer shall determine completeness and refuse all applications that are incomplete.

LAND USE DISTRICT: Wind Farm Industrial		
Accurate Site Plan:		Attached
Elevations or Scale:		Attached
Photos or Representations of Proposed WECS:		Attached
Manufacturers Specifications:		Attached
Analysis of Visual Impact:		Attached
Analysis of Noise:		Attached
Report on any Public Consultation:		M Attached
Reclamation/Decommissioning Plan:		Attached
Impact on Local Road System:		Attached
Setback and Separation Distance Chart:		Attached
Tower Access and Safety:		Attached
Color and Finish:		M Attached
Results of Applicant Circulation to Other Government Levels:		
Alberta Utilities Board		M Attached
Tranport Canada		Attached
NAV Canada		X Attached
Alberta Tourism, Parks, Recreation and Culture		Attached
Alberta Environment		M Attached
Alberta Infrastructure and Transportation		Attached
Alberta Sustainable Resources	N/A	Attached



Space & erecta the later was strenged

Preview

S LINC SHORT LEGAL TITLE NUMBER 0021 476 958 4;30;7;14;NW 131 096 513 LEGAL DESCRIPTION MERIDIAN 4 RANGE 30 TOWNSHIP 7 SECTION 14 QUARTER NORTH WEST CONTAINING 64.7 HECTARES (160 ACRES) MORE OR LESS EXCEPTING THE ROADWAY ON PLAN 6552BM CONTAINING 1.441 HECTARES (3.57 ACRES) MORE OR LESS EXCEPTING THEREOUT ALL MINES AND MINERALS ESTATE: FEE SIMPLE MUNICIPALITY: MUNICIPAL DISTRICT OF PINCHER CREEK NO. 9 REFERENCE NUMBER: 941 041 807 REGISTERED OWNER(S) REGISTRATION DATE (DMY) DOCUMENT TYPE VALUE CONSIDERATION 131 096 513 29/04/2013 TRANSFER OF LAND SEE INSTRUMENT OWNERS STACEY CLYDE STAUFFER AND MICHEL MARIE STAUFFER BOTH OF: ALBERTA TOK 1WO AS JOINT TENANTS (DATA UPDATED BY: 131107583)

<u>Close</u>



DEVELOPMENT PERMIT APPLICATION FOR WIND ENERGY CONVERSION SYSTEMS

DEVELOPMENT PERMIT APPLICATION NO. 2018 -52

Date Application Received _____

RECEIPT NO.

PERMIT FEE

SECTION 1: GENERAL INFORMATION (completed by all permit applicants)

Applicant: ______ Pincher Creek , L.P. c/o Enel Alberta Wind Inc. (a subsidiary of Enel Green Power North America, Inc.)

Address: 1110–1255 Boulevard Robert Bourassa Montréal, Québec, H3B 3W7 Telephone: (514) 397-0463

Owner of Land (if different from above): Stauffer Ranches

Address:_____

Interest of Applicant (if not the owner): _____

SECTION 2: PROPOSED DEVELOPMENT (completed by all permit applicants)

I/We hereby make application for a Development Permit in accordance with the plans and supporting information submitted.

A BRIEF DESCRIPTION OF THE PROPOSED DEVELOPMENT IS AS FOLLOWS:

Total number of new WECS:		2			
Category of Proposed WECS:		3			
If expansion of existing, the overall to	otal:	6			
Legal Description of Lands to be Use	d:	Lot(s)	Block(s)	Pla	n
		Quarter Section	Sec-14	Fwp-7 Rge-	-30 Mer-4
Estimated Value of Construction:	N/	A			
Estimated Commencement Date:	September 2018 December 2019				
Estimated Completion Date:					
Lotination of inplotion bate.					

Turbines 8,9

All of the following must be attached before the application is considered complete. The Development Officer shall determine completeness and refuse all applications that are incomplete.

LAND USE DISTRICT: Wind Farm Industrial		
Accurate Site Plan:		Attached
Elevations or Scale:		Attached
Photos or Representations of Proposed WECS:		Attached
Manufacturers Specifications:		Attached
Analysis of Visual Impact:		M Attached
Analysis of Noise:		Attached
Report on any Public Consultation:		M Attached
Reclamation/Decommissioning Plan:		Attached
Impact on Local Road System:		Attached
Setback and Separation Distance Chart:		Attached
Tower Access and Safety:		Attached
Color and Finish:		Attached
Results of Applicant Circulation to Other Government Levels:		
Alberta Utilities Board		Attached
Tranport Canada		Attached
NAV Canada		Attached
Alberta Tourism, Parks, Recreation and Culture		Attached
Alberta Environment		M Attached
Alberta Infrastructure and Transportation		Attached
Alberta Sustainable Resources	N/A	□ Attached

SECTION 4: AUTHORIZATION

The information given on this form is full and complete and is, to the best of my knowledge, a true statement of the facts in relation to this application for a Development Permit.

I also consent to an authorized person designated by the municipality to enter upon the subject land and buildings for the purpose of an inspection during the processing of this application.

_{DATE:} June 5, 2018

Addin Applicant

Registered Owner

Information on this application form will become part of a file which will be considered at a public meeting. Any portion of the application determined to be incomplete by the Development Officer shall be rectified before the application is accepted and a public meeting date is set.



SpinIIHost

Preview

S SHORT LEGAL LINC TITLE NUMBER 0035 086 172 4;30;7;14;SE 141 295 859 +1 LEGAL DESCRIPTION MERIDIAN 4 RANGE 30 TOWNSHIP 7 SECTION 14 QUARTER SOUTH EAST CONTAINING 64.7 HECTARES (160 ACRES) MORE OR LESS EXCEPTING THEREOUT: HECTARES (ACRES) MORE OR LESS A) PLAN 1210006 - SITE 3.18 7.85 (AREA A) EXCEPTING THEREOUT ALL MINES AND MINERALS ESTATE: FEE SIMPLE MUNICIPALITY: MUNICIPAL DISTRICT OF PINCHER CREEK NO. 9 REFERENCE NUMBER: 121 014 566 +1 REGISTERED OWNER(S) REGISTRATION DATE(DMY) DOCUMENT TYPE VALUE CONSIDERATION 141 295 859 30/10/2014 TRANSFER OF LAND SEE INSTRUMENT OWNERS STAUFFER RANCHES INC.

Close